

MP 94.58 Cresco Station



MP 94.62 PA Route 390 OH Bridge



MP 95.00



MP 95 Marker



MP 96.00







MP 97 Marker & Paradise Stub



MP 97.0 Paradise Stub





MP 97.5 MP 97.7



MP 97.9



MP 97.37 Devils Hole Rd Crossing



MP 98.00



Page 1-65 MP 98.2



MP 98.5

MP 98.7 to 99.1: Curve 44 & Original Paradise Cut Alignment



MP 98.8





MP 99.5



MP 100 Marker



MP 100 Marker



MP 100.3 Approaching Mount Pocono Station



MP 100.3 Mount Pocono Station



MP 100.4 Approaching Mount Pocono Station



Page 1-68 MP 100.5



MP 100.25 PA 611 UG Bridge



MP 101.0 MILL







MP 101.6 Mill Siding Crossover



MP 101.6B Mill Siding Crossover



MP 101.07 Fairview Av OH Bridge



MP 101.30 Mill Siding East End







MP 102.28 Mill Siding West End



MP 102.54 Summit Av Crossing & Pocono Summit Station



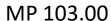
MP 102.54 Summit Av Crossing



MP 102.71 Cramer Siding



MP 102.71 Cramer Siding







MP 103.45 Monanock Siding


SCRANTON-NEW YORK CITY INTERCITY PASSENGER RAIL ANALYSIS CORRIDOR OVERVIEW & ASSUMPTIONS



MP 104 Marker



MP 105.00



MP 106.00





MP 106.0



MP 107.00



MP 107.39 TOBY



MP 107.49 TOBY



MP 107.49 TOBY Block Sign




MP 107.61 Toby Sidling East End Switch, PA423 Crossing, Tobyhanna Station & Old Tower



MP 107.61 Tobyhanna Station



MP 107.61 Tobyhanna Station



MP 107.61 PA423 Crossing & Tobyhanna Tower



MP 107.70 Toby Siding SW



MP 107.65 Approaching Toby Siding East End Switch



MP 107.61 Tobyhanna Tower



MP 107.81 PA 423 Crossing & Tobyhanna Tower



MP 108.0 Marker & Toby Siding West End Switch